

### I-84 HARTFORD PROJECT

# I-84 Hartford Project Public Advisory Committee Meeting #12

June 14, 2016

# Meeting Agenda

- 1. Recap April Meeting
- 2. Alternatives Analysis
- 3. Screening Report
- 4. Predictive Routing Tool
- 5. Public Involvement

# Recap of April OPS

- April 20<sup>th</sup> 21<sup>st</sup>
- PAC, Working Groups
- Informal design discussions
- Youth activities





# PAC Meeting #11

- Parker Memorial Community Center
- 39 attendees
- Discussed recommendation to remove Alts
   2 and 4
- Presented new capped options
- Introduced east-west greenway concept

#### Other events

- Urban Design Working Group
- Bike/Ped/Transit Working Group
- Traffic and Parking Working Group

#### Youth Activities

- Hands on activities:
  - Touch road construction materials
  - Build-your-own bridge
  - Color / sticker Hartford
  - Identify where live/go to school on maps



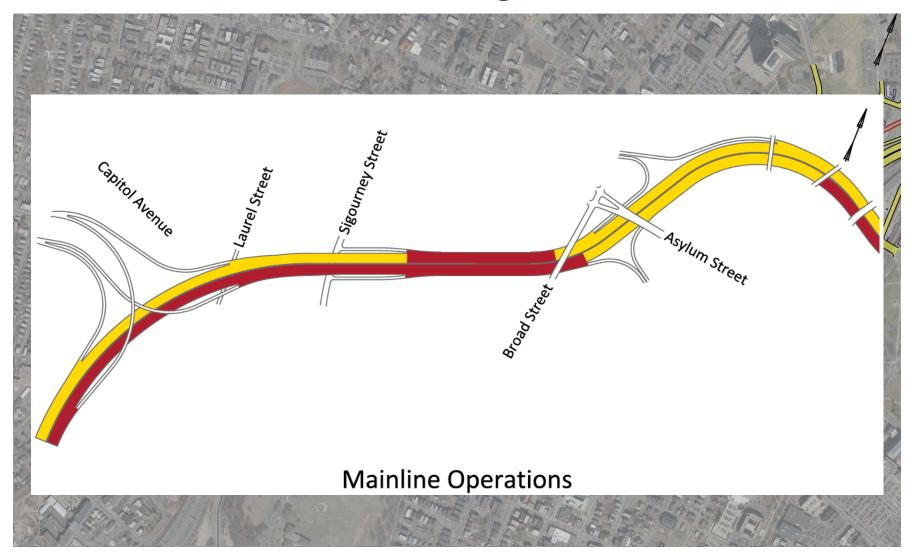
84 Alternatives Analysis Update



#### Parkville Meeting

- Concerns over access to New Park Ave business district
- Requested analysis of new ramp system with direct connection to Sisson Avenue
- Project Team prepared routing diagrams to illustrate vehicular paths

## Interchange W7



#### Interchange Option W7

- Pros
  - High speed direct connection to Sisson Ave.
  - Good local road traffic operations
  - No changes to travel patterns
- Limitations
  - Poor highway traffic operations
  - Potential safety concerns
  - No improvement to local network connectivity
  - No developable land created
  - Visual barrier
  - Cost

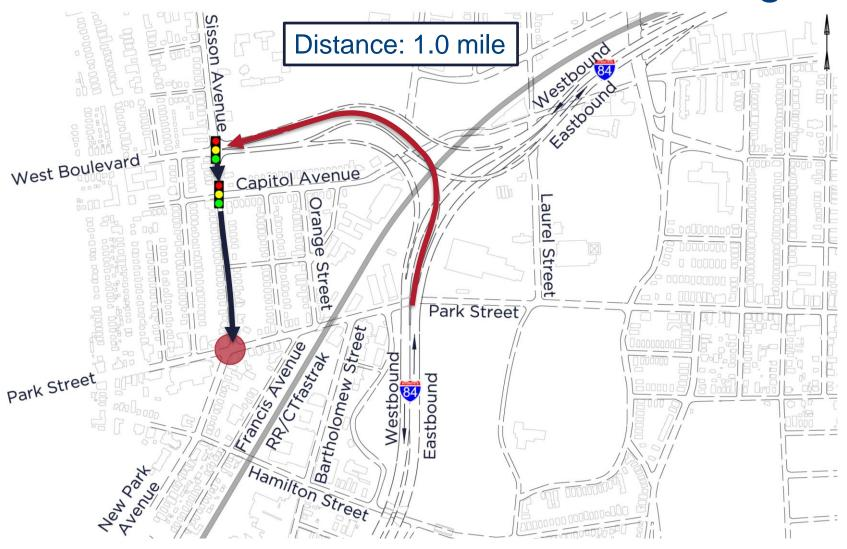
# Interchange W3-3



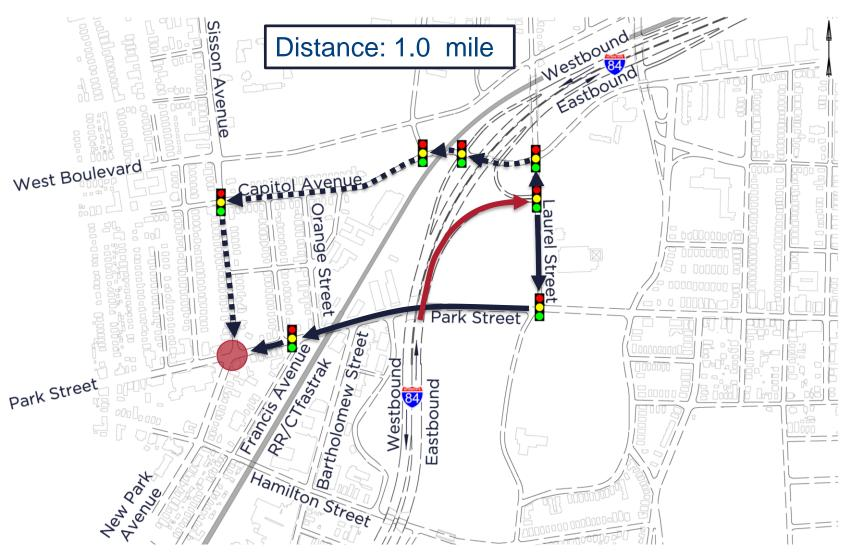
#### Interchange W3-3

- W3 was revised based on Parkville OPS in August
- Pros
  - Good Traffic Operations (local and highway)
  - Improved east/west connectivity
  - Creates development opportunities
  - Eliminates visual barrier
  - Improves Bike / Ped connections
  - Network redundancy
  - Development opportunities
- Impacts more properties

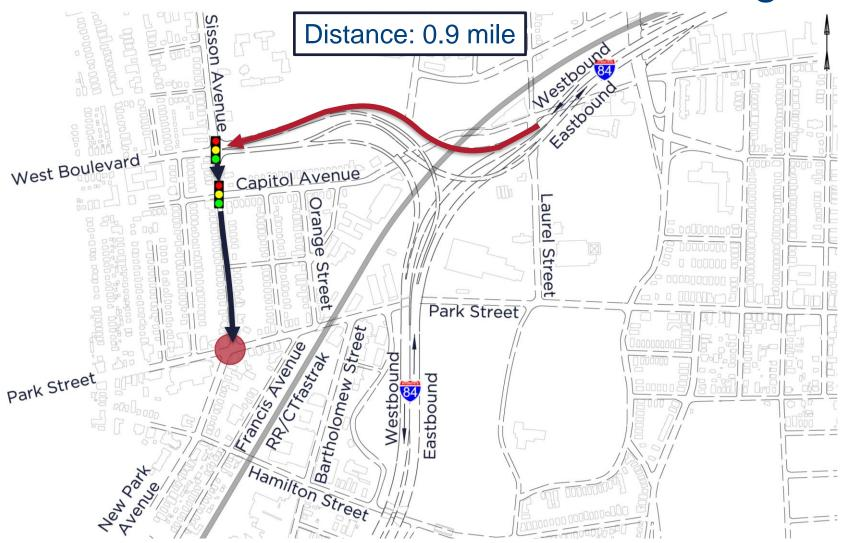
#### To Parkville from the west - Existing



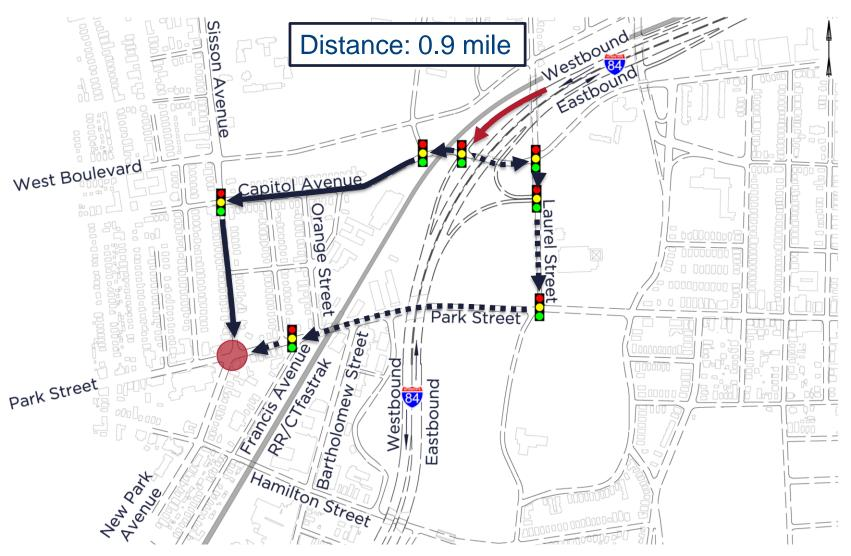
#### **To** Parkville from the west – W3-3



#### To Parkville from the east - Existing



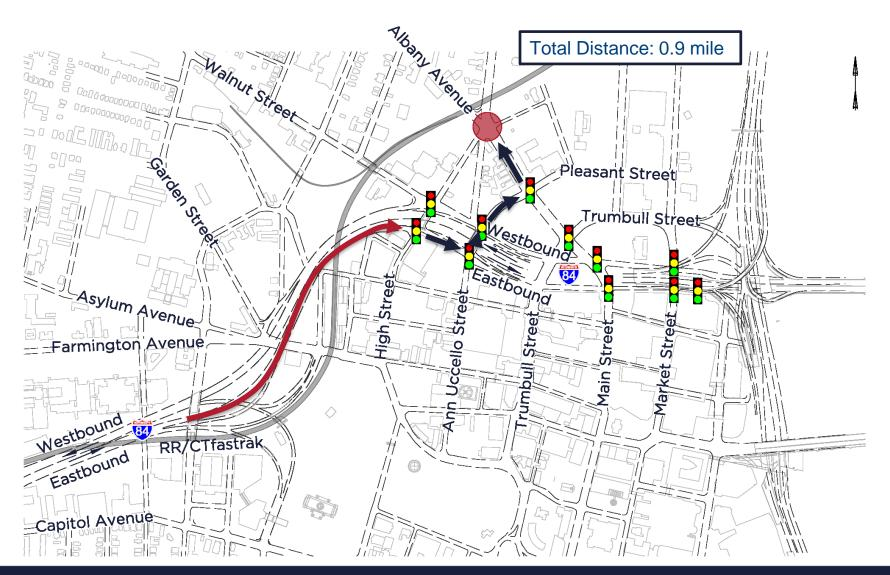
#### **To** Parkville from the east – W3-3



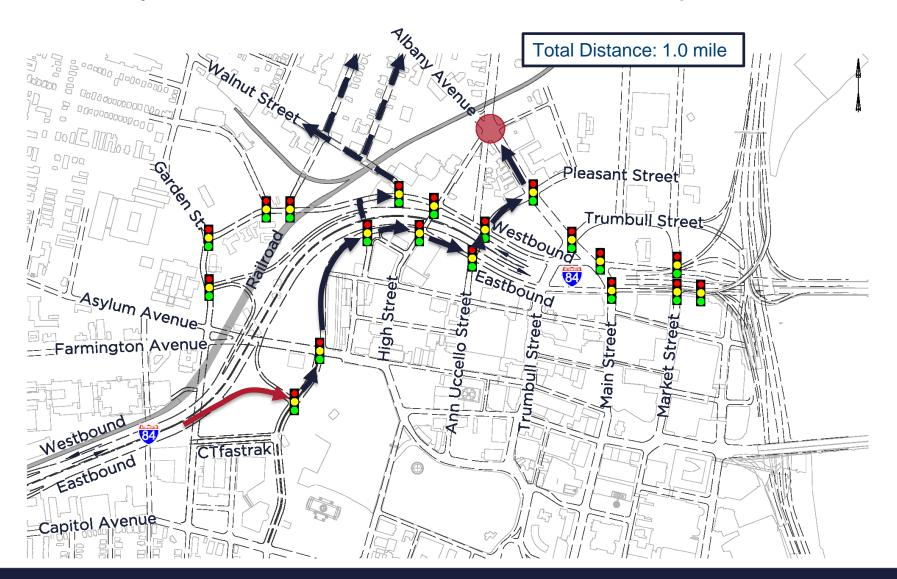
## **Upper Albany Meetings**

- Access to Albany Avenue
  - Major commercial corridor
  - High/Trumbull ramps important
- Benefit to neighborhood uncertain
  - Concern about rising cost of living
  - New development will threaten existing businesses
- Job opportunities are essential

#### To Albany Ave. at Main St. from the west - Existing



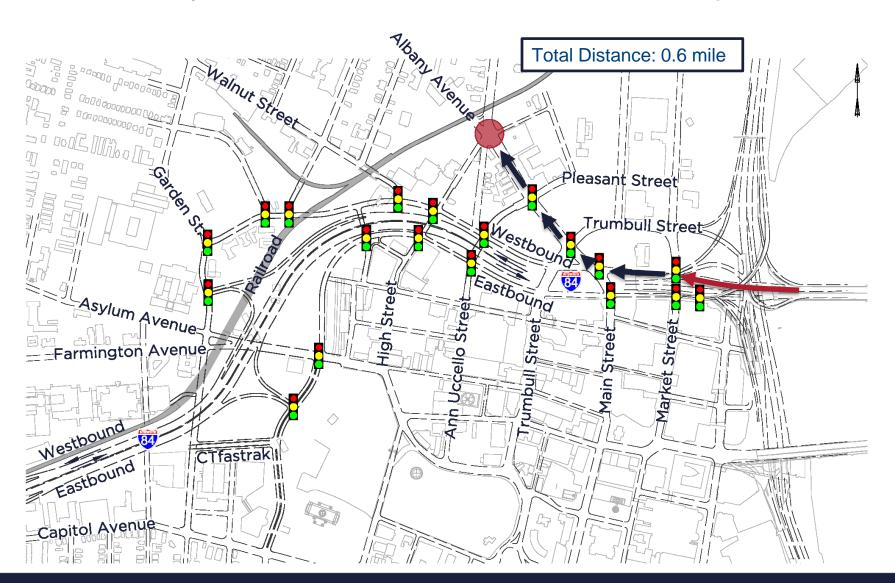
#### To Albany Ave. at Main St. from the west - Proposed



#### To Albany Ave. at Main St. from the east - Existing



#### To Albany Ave. at Main St. from the east - Proposed



#### Coordination with The Hartford

- Several recent stakeholder meetings
- Understand The Hartford's goals
- Initiate planning of rail station annex







# 84 PAC Feedback survey



The Project Team is refining options for shielding the highway from neighborhoods, providing new connections across I-84, and creating a new eastwest greenway.

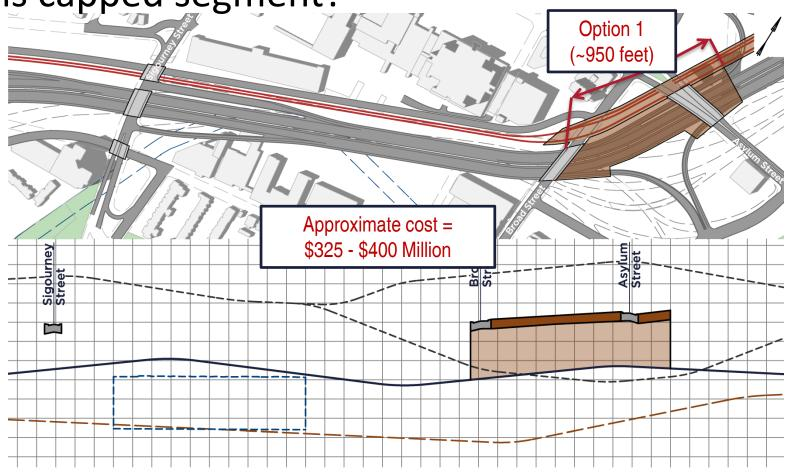
We are looking for your help in determining which options achieve these objectives bearing in mind:

- 1. Value (how important is it?)
- 2. Cost (is it a wise investment?)

# Options developed so far...

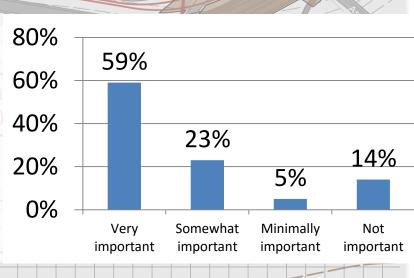
- Tunnel
- Capping I-84 (full or partial)
- Noise/visual walls/landscaping
- Elevated greenway

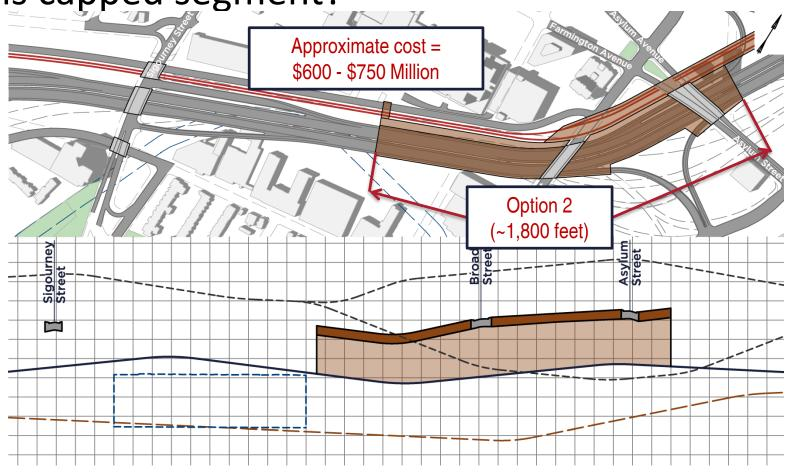
\* Tunnel and full cap from Asylum to Capitol Avenue are prohibitively expensive

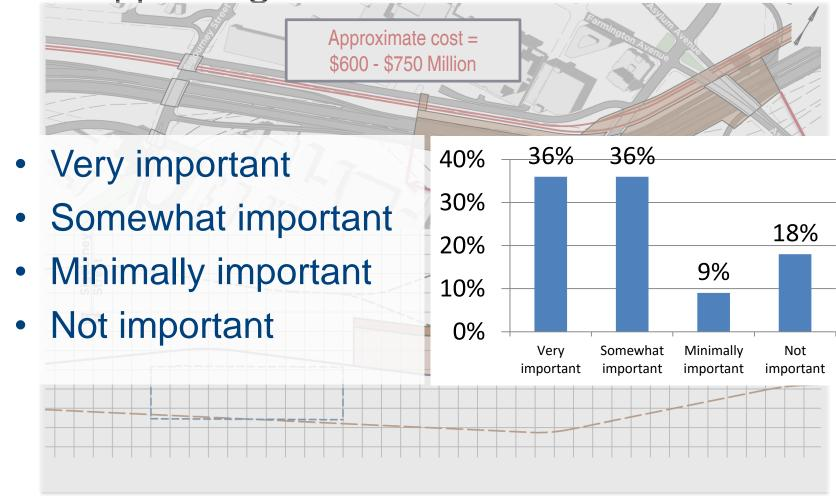


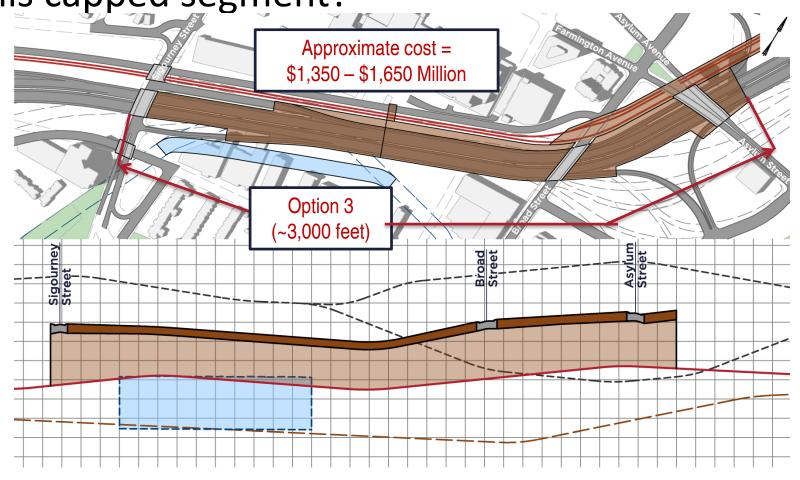


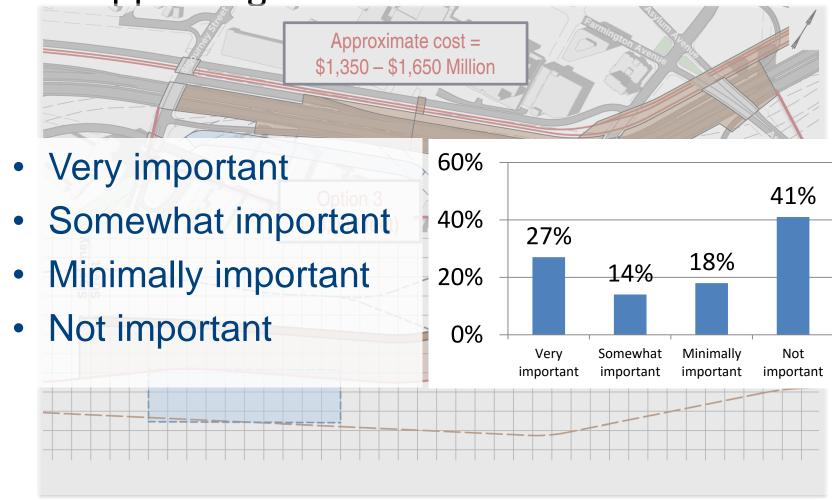
- Very important
- Somewhat important
- Minimally important
- Not important

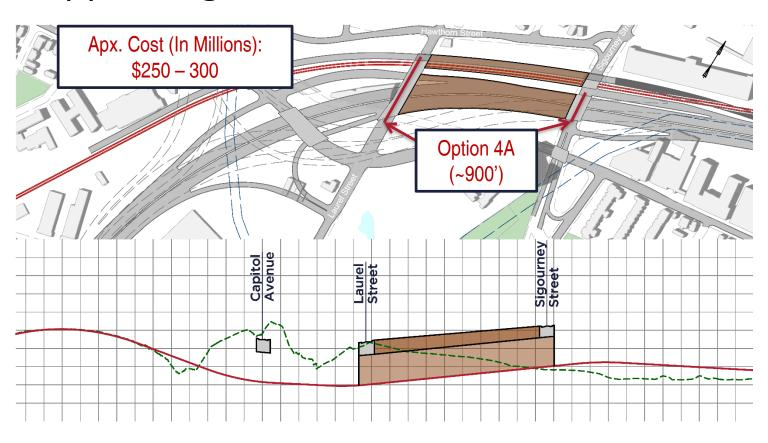


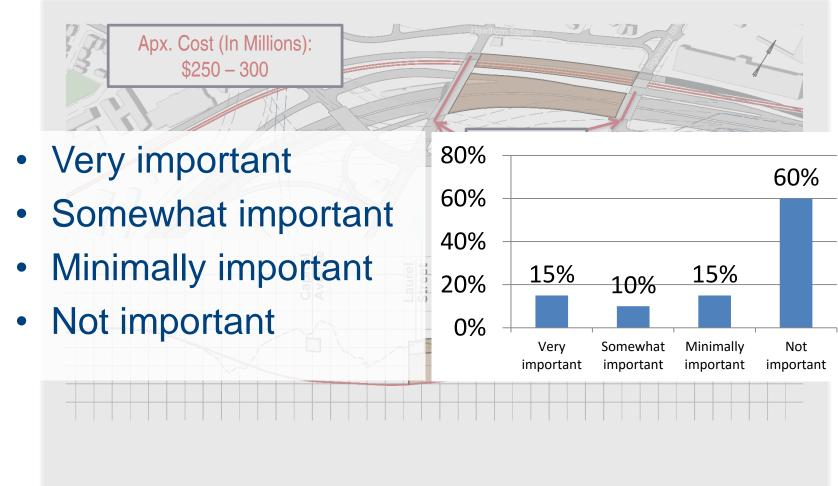


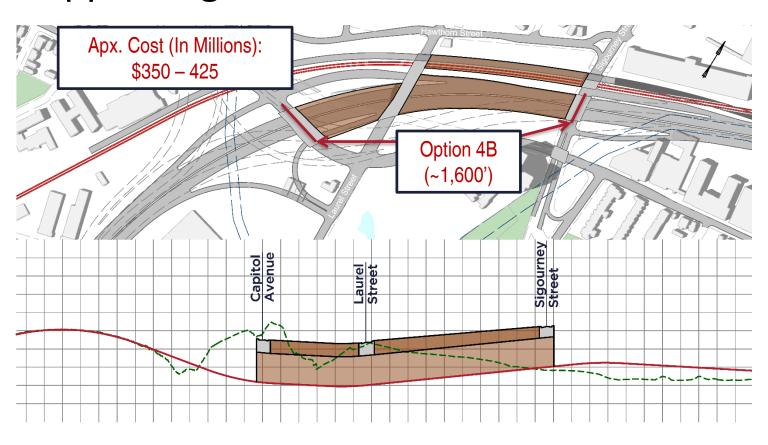


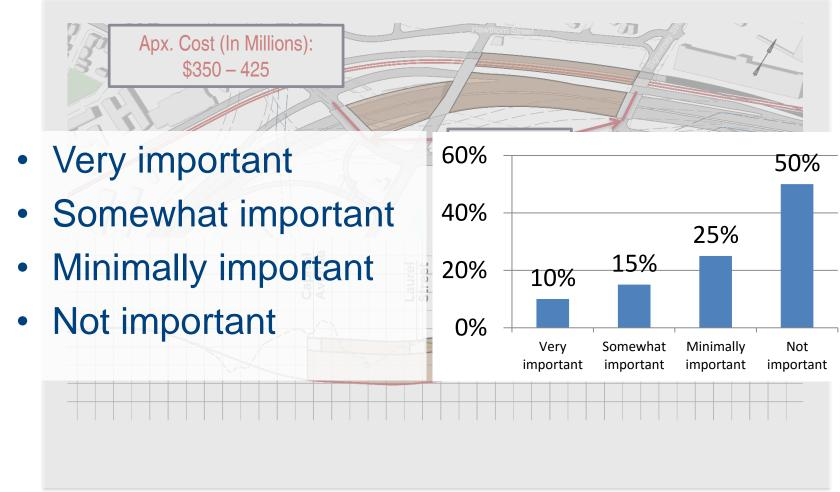












# How important to the I-84 Hartford project is the east-west greenway concept?

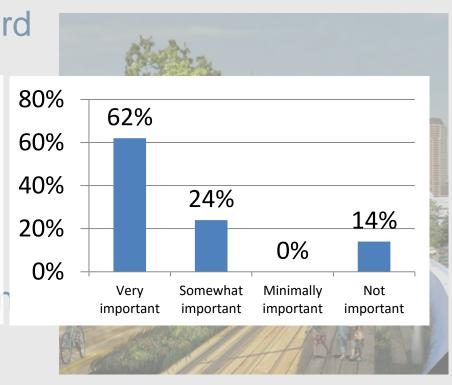
- New linear park for Hartford
- Connects neighborhoods,
   Bushnell Park, Union
   Station, Downtown
- Accessible to bikes and pedestrians
- Commuting and recreation
- Total cost of \$200-240 million for elevated option



World-class design: Hartford's "High Line" park

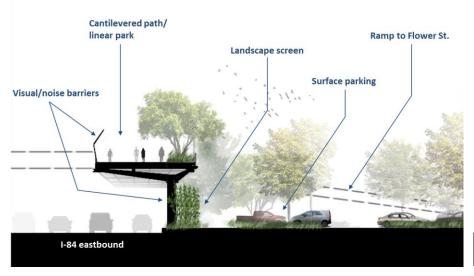
# How important to the I-84 Hartford project is the east-west greenway concept?

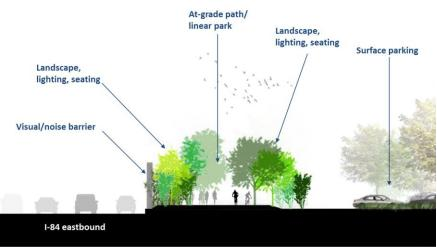
- New linear park for Hartford
- Connects neighborhoods
  - Very important
  - Somewhat important
- Minimally important
  - Not important
- Total cost of \$200-240
   million for elevated option



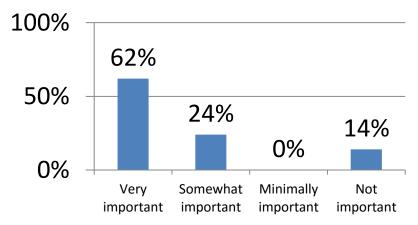
World-class design: Hartford's "High Line" park

# If a greenway is part of the Project, should it be elevated or at-grade?






- 1 elevated
- 2 At-grade





## 84 Urban Design Opportunities



**I-84 Corridor** 

**Existing Conditions** 



I-84 Corridor

Public Improvements



I-84 Corridor

Public Improvements

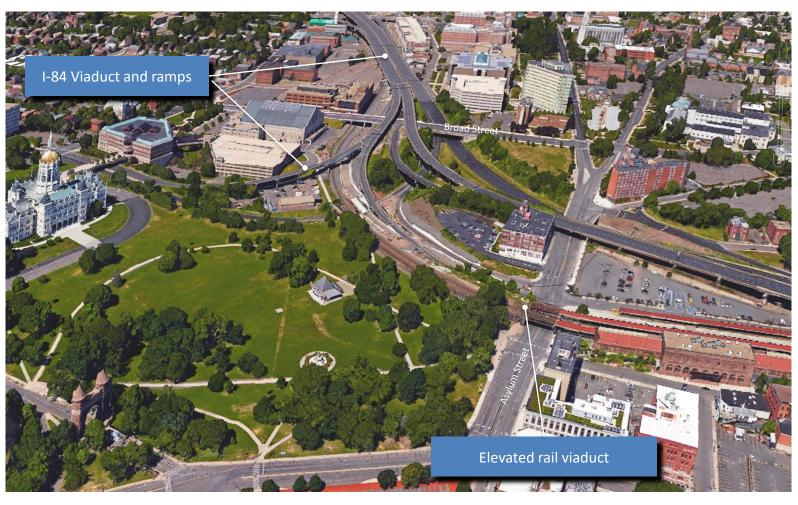


**I-84 Corridor** 

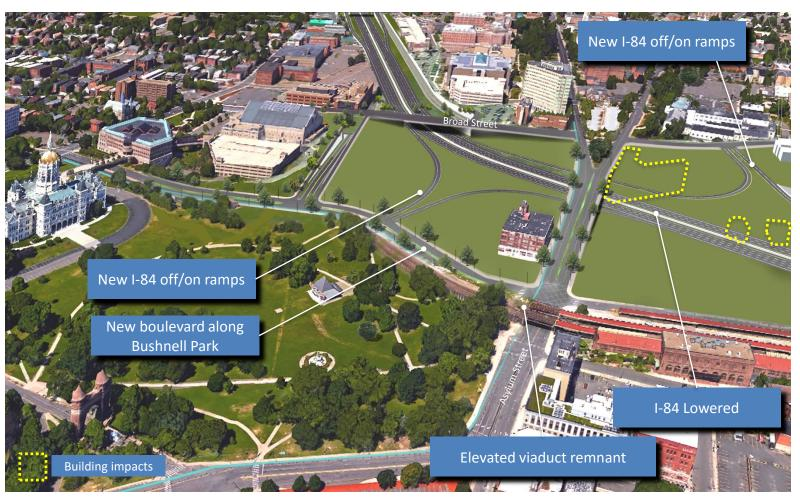
**Private** Investment Opportunities



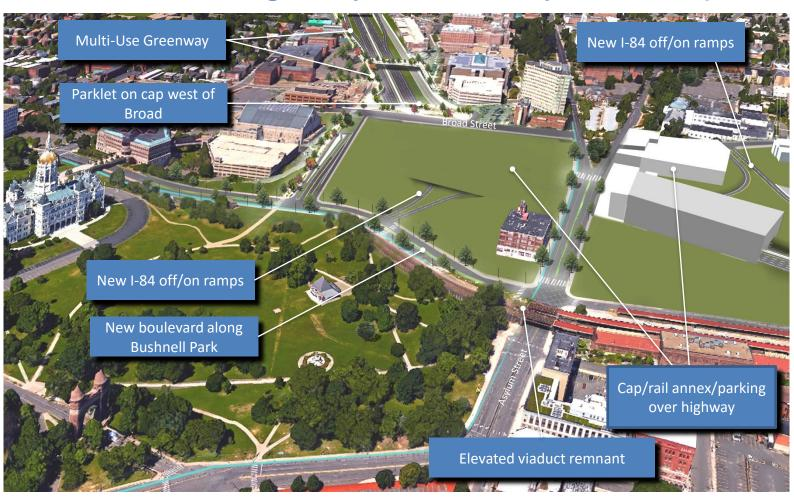
# Asylum/Broad/Bushnell Park Existing Conditions



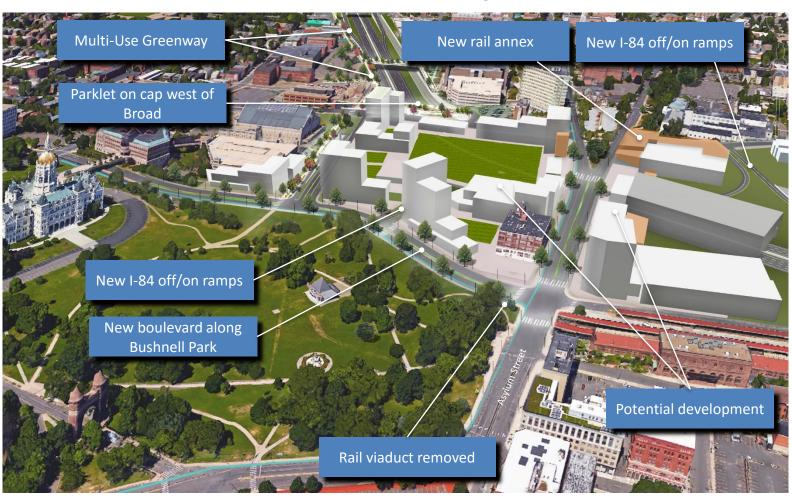
### Asylum/Broad/Bushnell Park Lowered Highway



### Asylum/Broad/Bushnell Park Lowered Highway, Greenway, and Cap



### Asylum/Broad/Bushnell Park Potential Development




# View from Flower Street towards I-84 Existing conditions



### View from Flower Street towards I-84 Lowered Highway Alternative



# View from Flower Street towards I-84 With elevated greenway and barrier wall




# View from Flower Street towards I-84 With greenway, barrier wall, landscape, and ramp



### Bicycle and Pedestrian Accommodations




#### **Protected Intersections**





## 84 NEPA Efforts




## Purpose and Need Update

- Minor revisions/reformatting
- CTDOT/FHWA concurrence received
- Under PAC P&N Working Group Review
- Under cooperating and participating agency review

## **Agency Coordination Plan**

- Revised to reflect EIS
- Revised to embellish methodology section
- Under cooperating and participating agency review




## **Agency Coordination Meeting**


- Meeting #6 on May 17, 2016
- Topics discussed include:
  - Revised Purpose and Need
  - Revised Agency Coordination Plan
  - Alternatives Development Update
  - Methodologies
  - Agency dialogue on historic resource impacts

### NEPA/CEPA Schedule

- Major DEIS Chapters underway
- DEIS distribution/public review Summer 2017
- Holding ROD date of 4<sup>th</sup> Quarter 2018

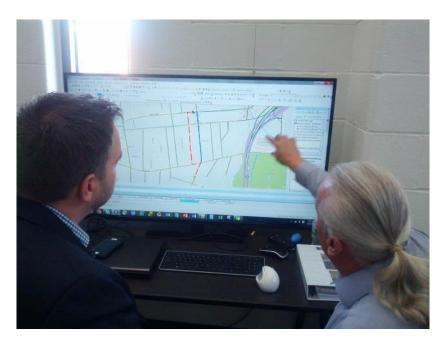


## 84 Online Travel Routing Tool



### Origin – Destination Travel Time Tool

- BETA tested at April PAC/OPS:
  - Generates travel times using segmental and intersection delay
  - Creates shortest path by time
  - Limited to our 'sub area model'




### Origin – Destination Travel Time Tool

- Takeaways/Enhancements:
  - Enhance routing logic
  - Add missing traffic control elements
  - Provide alternate route options
  - Improve appearance for public

consumption

Other modes





## 84 Public Involvement



## Recent Stakeholder Meetings

- Hartford.Health.Works, 4/27
- Parkville NRZ, 5/11
- The Hartford, 5/13
- Upper Albany, 5/18 & 6/2
- CREC/RSCO, 6/9







### Other Recent Events

- Museum Academy
   Exhibition Night, 5/5
- Know Good Market, Parkville, 5/12
- NINA Walk, 5/25
- CICD Puerto Rican Parade, 6/5









## Spring/Summer 2016

- Preliminary Screening Report finalized by June 2016
- FHWA to issue EA or EIS determination end June 2016
- I-91/I-84 Interchange Study to begin this summer
- Improvements to online interactive tools underway

### Thank You!

Thank you for your time. We appreciate your commitment to helping us reach the best possible solution for the State of Connecticut, the Capitol Region, and the City of Hartford.

-Your I-84 Hartford Project Team